


Area Planning Sub-Committee

20/02010/FUL 62 Heworth Road

Site Location Plan KEY:

Ordnance Survey, (c) Crown Copyright 2020. All rights reserved. Licence number 100022432

SITE LOCATION PLAN - SCALE 1:1250 @ A4



Area Planning Sub Committee Meeting - 12 August 2021

Proposed Block Plan

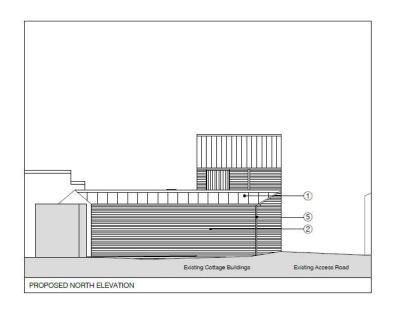


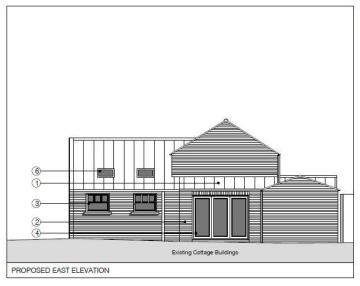
Area Planning Sub Committee Meeting - 12 August 2021

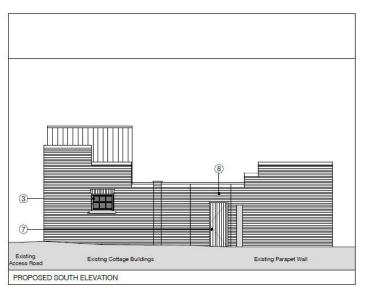
Proposed Site Plan

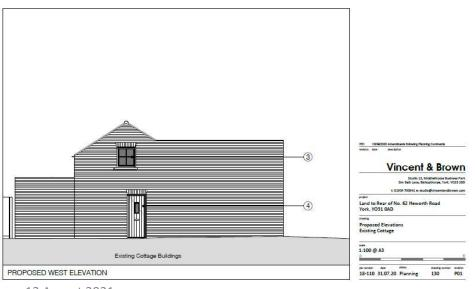


Proposed Elevations – Existing Cottage









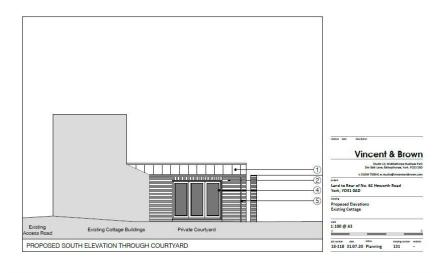
MATERIAL KEY

Rooflights
 Timber Pedestrian Gate
 Parapet Wall Re-introduced

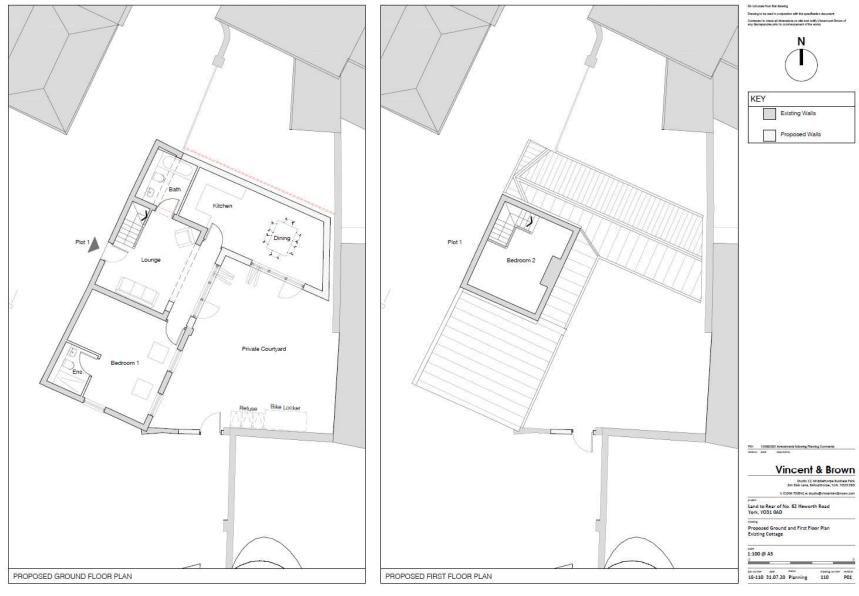
Area Planning Sub Committee Meeting - 12 August 2021

Proposed Elevations (2) – Existing Cottage

Compain to what this register of the systematic diseased contents of the analysis of the contents of the analysis of the systematic part of the systematic part

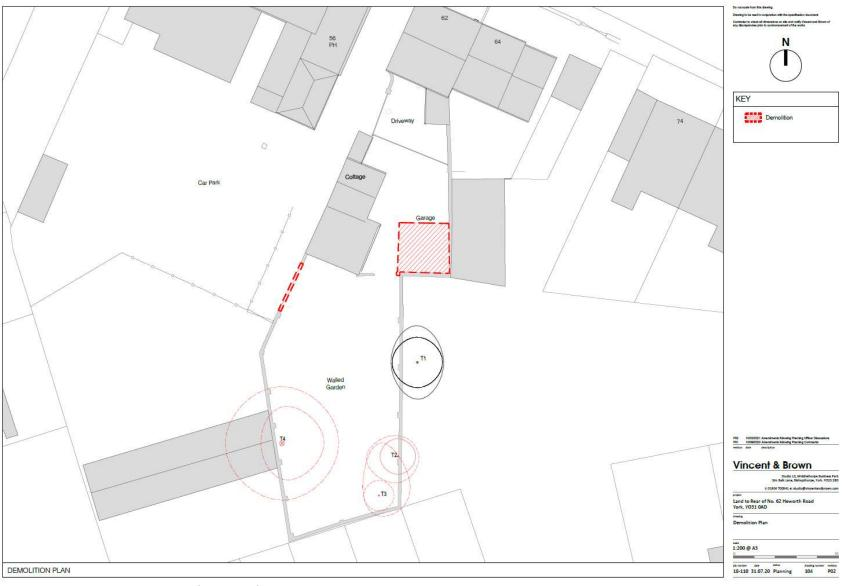


Proposed Ground and First Floor Plans – Existing Cottage



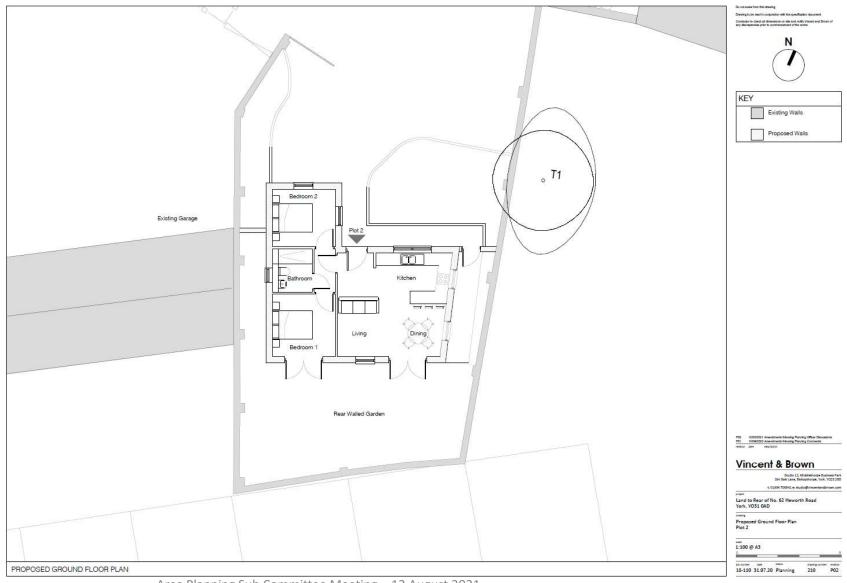
Area Planning Sub Committee Meeting - 12 August 2021

Proposed Demolition



Area Planning Sub Committee Meeting - 12 August 2021

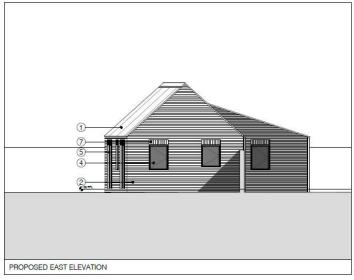
Proposed Ground Floor Plan – Plot 2

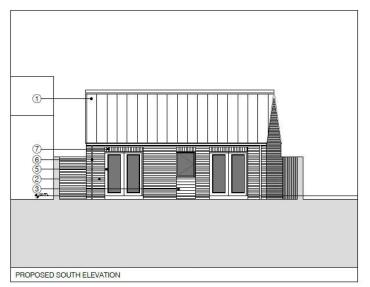


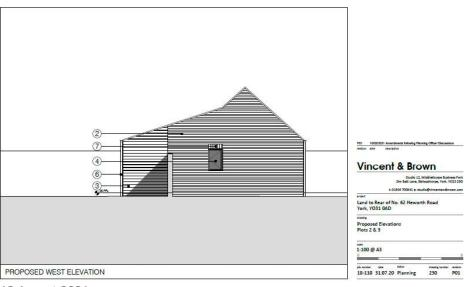
Area Planning Sub Committee Meeting - 12 August 2021

Proposed Elevations New Build









Area Planning Sub Committee Meeting - 12 August 2021

Contractor to check all dimensions on site and notify Vinces any discrepancies prior to commencement of the works

MATERIAL KEY

- 1 Red Pantile Roof to match existing

- Brick Soldier Course
- (8) Timber Pedestrian Gate

Cottage building from access lane



Area Planning Sub Committee Meeting - 12 August 2021

Site from access lane



Area Planning Sub Committee Meeting - 12 August 2021

View of site from Heworth Road with access lane



Area Planning Sub Committee Meeting - 12 August 2021

Rear of 62 and 64 Heworth Road



Area Planning Sub Committee Meeting - 12 August 2021

Land at rear



Area Planning Sub Committee Meeting - 12 August 2021